





SCAN QR CODE AND LEARN MORE


™ SCORPION, VECTOR, TRINITY and TRON are registered trademarks of Quantum-Systems GmbH. Document Number: QS_Trinity_Overview_Cameras_V01_220711 Copyright © July, 2022 Quantum-Systems GmbH. All rights reserved. Dornierstrasse 11 82205 Gilching, Germany quantum-systems.com



TRINITY F90+ CAMERAS

QUANTUM-SYSTEMS | TRINITY F90+ | CAMERAS





Sony UMC-R10C **RGB** Camera

The Sony 7 cm 5.5 cm 2.9 cm 1.4 cm 0 cm -1.4 cm 2.8 cm 4.2 cm 5.6 cm 7 cm level RGB (j) DOWNLOAD The Sony UMCimages to creat type image sen images even in

Sony UMC-R10C **Technical Specification**



Sensor resolution GSD Trigger interval Sensor type Sensor format Sensor size Lens Shutter type Storage

Sample Data



FLIGHT ALTITUDE 100 m | 328 ft AGL




FLIGHT SPEED

GSD 2.66 cm/px

Payload weight RTF (ready to fly)

20.1 MP (5456 x 3632 px) 2.66 cm @100m AGL 1.1 seconds CMOS APS-C 23.2 x 15.4 mm f=16 mm, F2.8 428,7 g Focal plane SD card (external slot)





Sony RX1 RII **RGB** Camera

The Sony RX1 RII meets the highest demands for RGB image quality and resolution in everyday surveying and monitoring applications, especially in the mining, civil survey, and agriculture sector.

(j)

With its resolution of 42.4 megapixels, the Sony RX1RII is ideal for all applications where the highest requirements are placed on the images. The output possibilities vary from precise data sets like digital ortho photos (DOP),

digital terrain models (DTM), digital surface models (DSM), high-resolution point clouds and detailed 3D models.

Sony RX1 RII **Technical Specification**



Sensor resolution GSD Trigger interval Sensor type Sensor format Sensor size Lens Payload weight RTF Storage

Sample Data



FLIGHT ALTITUDE 120 m | 393 ft AGL




FLIGHT SPEED 17 m/s

GSD 1.55 cm/px



42.4 MP (7952 × 5304 px) 1.29 cm @100m AGL 1.4 seconds CMOS Full frame 35.9 mm × 24.0 mm f=35 mm, F2.0 693,7 g SD-Card (internal slot)



FLIGHT ALTITUDE 120 m | 393 ft AGL

FLIGHT SPEED

17 m/s

GSD 1.8 cm/px

Oblique D2M Five-lens RGB Camera


The Oblique D2M is a powerful oblique imaging system consisting of five high-resolution multidirectional cameras, making it the ideal tool for large scale 3D photogrammetry.

(j)

A fast trigger interval along with custom high-speed storage provides class-leading time efficiency without compromising data quality. The payload combines four oblique and one NADIR camera to capture complex geometries with ease.

This ensures remarkable detail even on slanted surfaces and makes Oblique D2M destined for 3D mesh generation of high-rise areas, industrial environments, archaeological sites and alike.





Qube 240 LiDAR Scanner

The Qube 240 is a geomatics grade LiDAR providing essential information by generating an accurate point cloud of the processed environment through 240,000 distance measurements per second.

(j)

The Qube 240 produces outstanding absolute accuracy that is achieved with the help of the integrated Applanix APX15 INS. It generates precise, three-dimensional information about the shape of the earth and its surface characteristics, which is crucial for example for mine operators when calculating stock volumes,

for energy companies when inspecting power lines, elevation models of ground under dense vegetation, or for feed biomass calculation. LiDAR technology allows for mapping infrastructure and surveying large areas also at night.

Qube 240 **Technical Specification**



Wavelength Maximum altitude Suggested altitude Precision Accuracy Scanner field of view Shots per second Point density @100 m Payload weight RTF Flight time

- Class 1 (Eye Safe)
- Applanix POSPacTM UAV, GNSS and INS software for PPK (license for one year included)
- YellowScan Cloudstation Software to generate survey grade LAS files (license must be bought separately)

* Precision, also called reproducibility or repeatability, accounts for the variation in successive measurements taken on the same target. Depends on altitude AGL

**Accuracy is the degree of conformity of a measured position to its actual (true) value

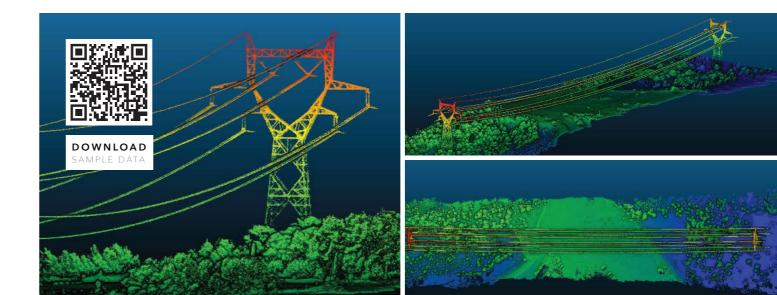
Sample Data



80 m | 262 ft AGL

FLIGHT SPEED

GSD 118 pts/sqm



- Multi-echo technology
- 905 nm 140 m AGL 100 m AGL 1.8 - 2.5 cm* < 3 cm** 70° 240,000 50 - 100 points/m² up to 3 echoes per shot 948,7 g 60 minutes



TRINITY F90+ MICASENSE REDEDGE-P

MicaSense RedEdge-P

RGB and Multispectral Data

The RedEdge-P is the ultimate premium solution for high-res RGB and multispectral data applicable for agriculture, forestry, environmental monitoring and more.

 (\mathbf{j})

The RedEdge-P is the premium multispectral camera for general plant health monitoring plus plant counting, early weed detection and other tasks requiring machine learning. With pan-sharpening.

RedEdge-P Technical Specification

Sensor resolution Wavelength

RGB color output GSD

Trigger interval Interfaces

Field of view Storage Payload weight RTF Dimensions External Power Power input

1456 x 1088 (1.6MP per MS band), 2464 x 2056 (5.1MP panchromatic band) Blue (475 nm center, 32 nm bandwidth), Green (560 nm center, 27 nm bandwidth), Red (668 nm center, 14 nm bandwidth), RedEdge (717 nm center, 12 nm bandwidth), near-IR (842 nm center, 57 nm bandwidth) 5.1 MP (global shutter, aligned with all bands)* 7.7 cm per pixel (per MS band) at 120m (393 ft) AGL 3.98 cm per pixel (panchromatic band) at 120m (393 ft) AGL 0.8 seconds 3 configurable GPIO / select from trigger input, PPS input, PPS output, and top of frame signals. Host virtual button. USB 2.0 port for WiFi. Serial. 10/100/1000 Ethernet. 50° HFOV x 38° VFOV (MS), 44° HFOV x 38° VFOV (PAN) **CFexpress Card** 503,7 g 8.9 x 7.0 x 6.7 cm (3.5in x 2.8in x 2.6in) 7.0 V - 25.2 V 5.5/7.0/10W (standby, average, peak)

*with appropriate post-processing

Sample Data



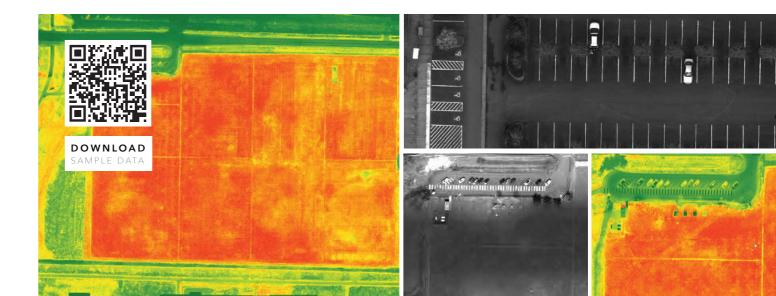
FLIGHT ALTITUDE 120 m | 393 ft AGL



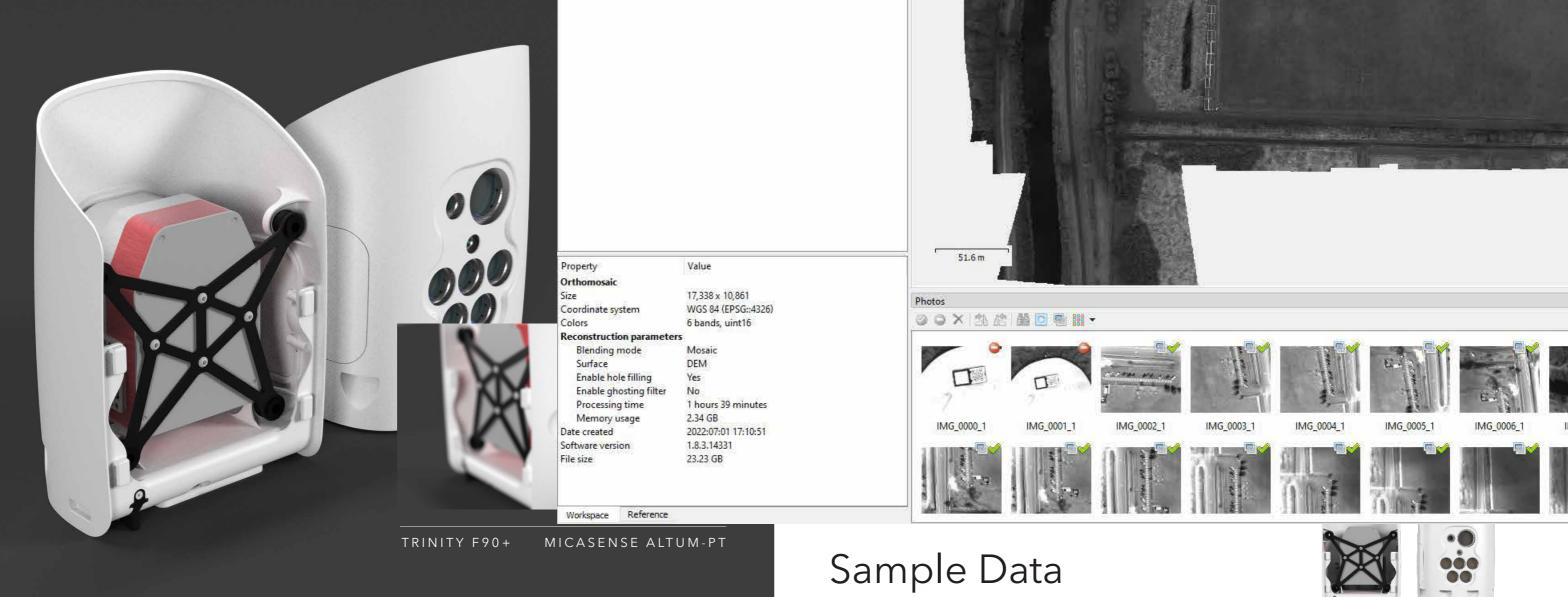
FLIGHT SPEED 17 m/s

7 m/s

GSD 4.01 cm/px







MicaSense Altum-PT

RGB, Multispectral and Thermal Camera

The Altum-PT is the best-in-class multispectral camera with synchronized thermal images applicable for production agriculture, phenotyping, and environmental monitoring.

(j)

The MicaSense Altum-PT captures synchronized multispectral, thermal, and panchromatic data for pixel-aligned outputs at incredibly high resolutions for advanced vegetation research applications.

These comprise plant health monitoring from early emergence and on, with thermal for water stress and irrigation system monitoring as well.



FLIGHT ALTITUDE 60 m | 197 ft AGL



FLIGHT SPEED 17 m/s



